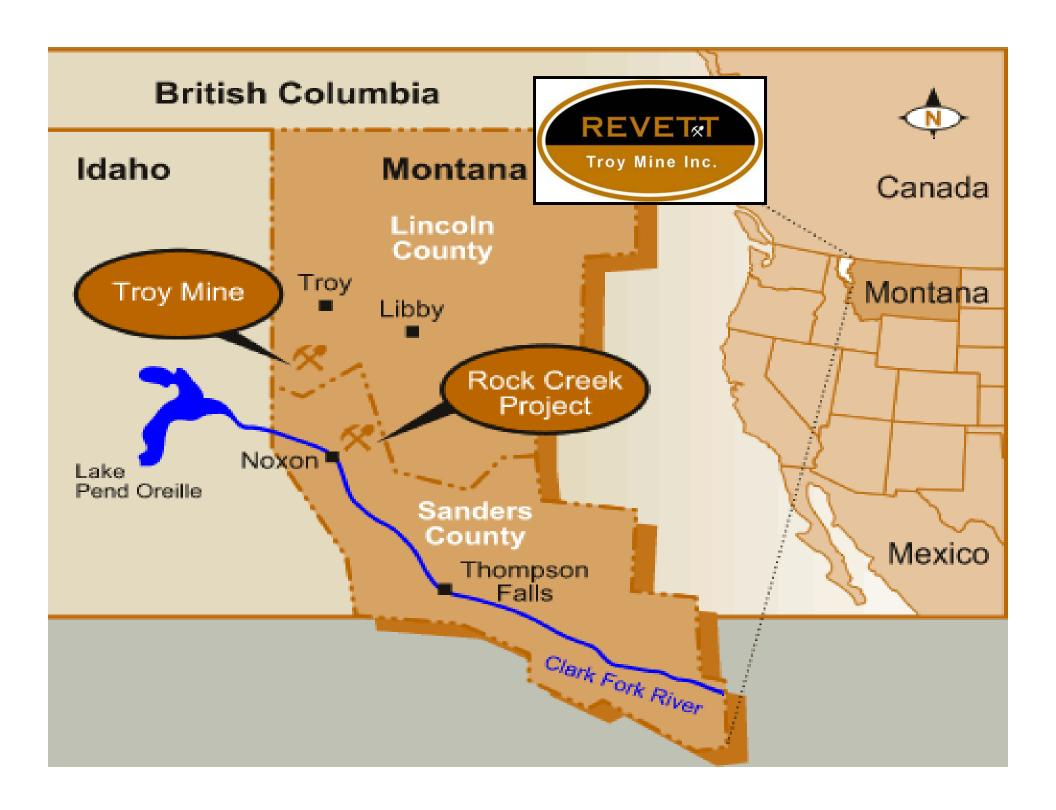
TWENTY FIRST CENTURY EXPLORATION AT THE TROY MINE, NORTHWEST MONTANA







TROY MINE HISTORY

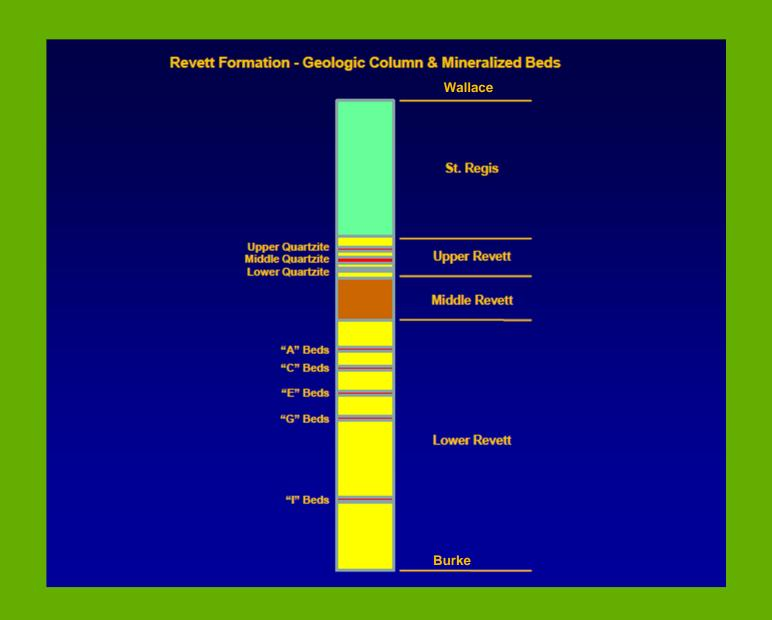
•	1940's	EARLIEST CLAIMS ON MT. VERNON, DROPPED
•	1958	E.B.WILLIAMS, STAKED 3 CLAIMS @ NORTH END
•	1963	BEAR CREEK MINING CO. (KENNECOTT) BEGAN PROSPECTING IN THE AREA
•	1963-1964	C.R. WEARE, STAKED CLAIMS ON SOUTH END,
•		THE SLIDE MINE
•	1964-1965	E.B.WILLIAMS, STAKED 52 CLAIMS @ NORTH END
•	1964-1965	BEAR CREEK MINING CO. (KENNECOTT) ACQUIRED WILLIAMS & WEARE CLAIMS AND STAKED CLAIMS.
•	1965-1971	DRILLING AND UNDERGROUND DEVELOPMENT
•	1973	KENNECOTT JOINT VENTURE WITH ASARCO
•	1979	CONSTRUCTION BEGAN (~\$90 MILLION)
•	1981	FIRST PRODUCTION (1997)
•	1993	MINE SHUT DOWN DUE TO LOW METAL PRICES
•	1999	REVETT MINERALS INC. ACQUIRED TROY MINE AND ROCK CREEK DEPOSIT
•	2004	21 st CENTURY EXPLORATION DRILLING & RENEWED PRODUCTION BEGAN

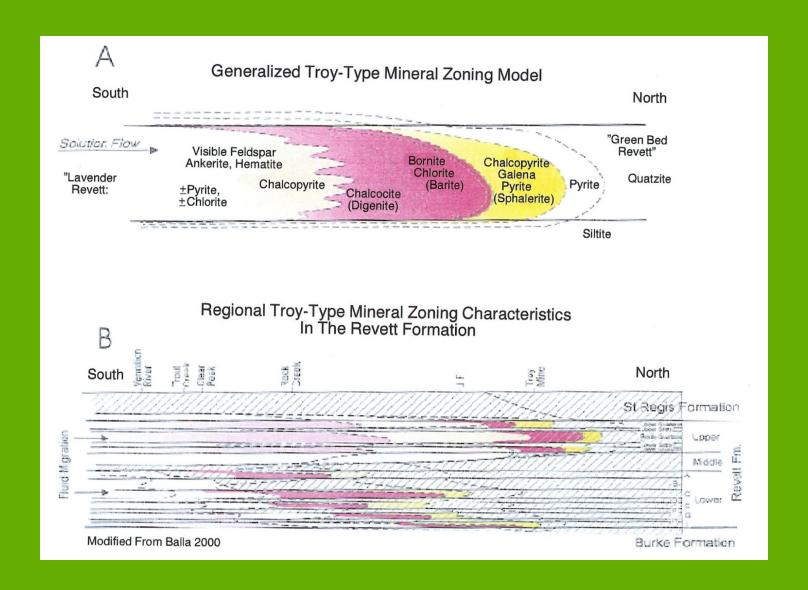
GENERAL GEOLOGY

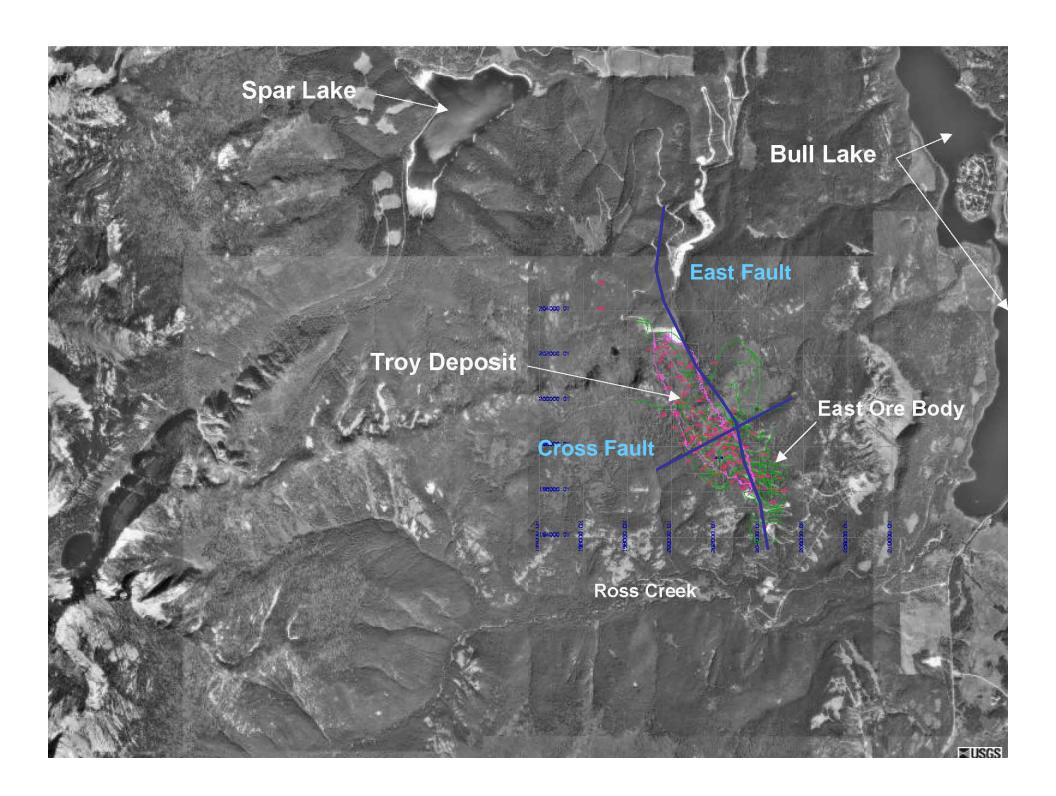
Revett Formation

Ravalli Group

Middle Proterozoic Belt Supergroup

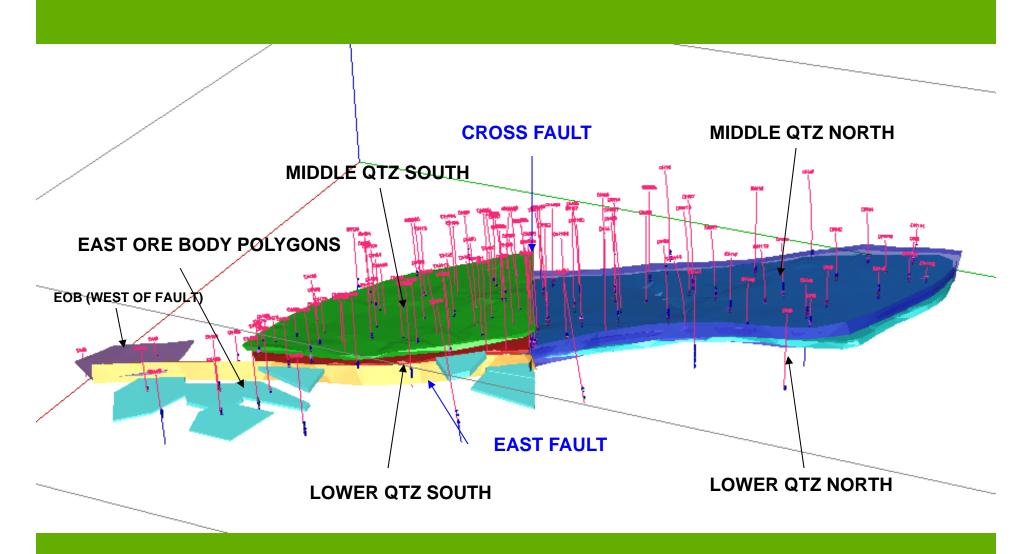


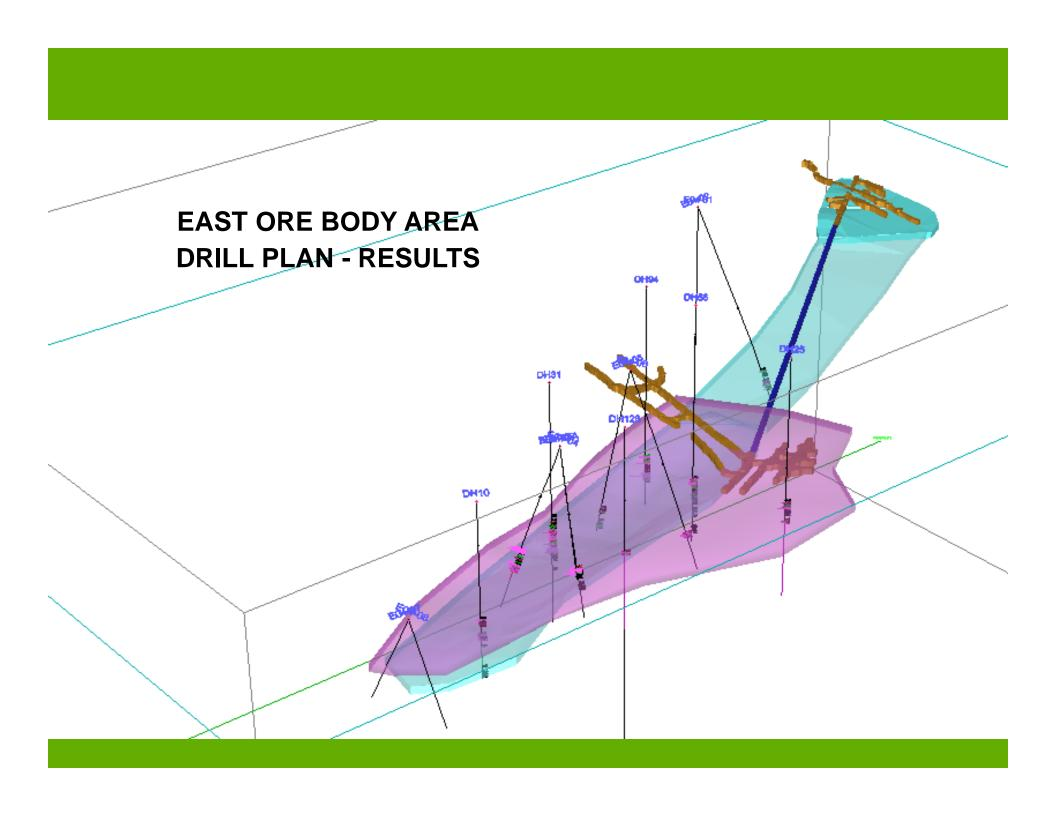


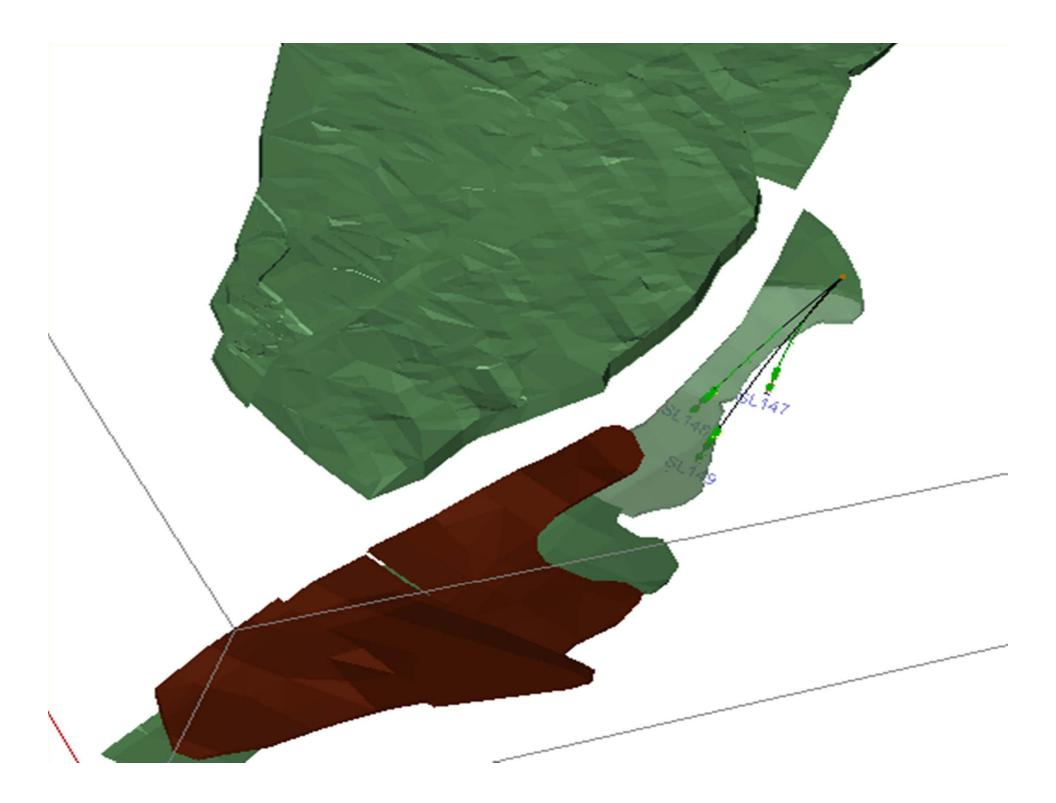


2004/2005 EXPLORATION

Previous Orebody Model








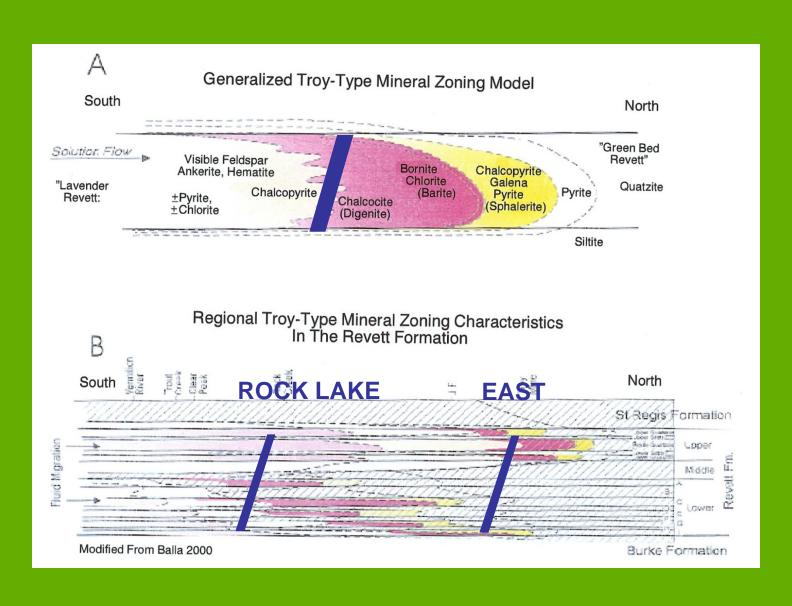
2006 & 2007 EXPLORATION

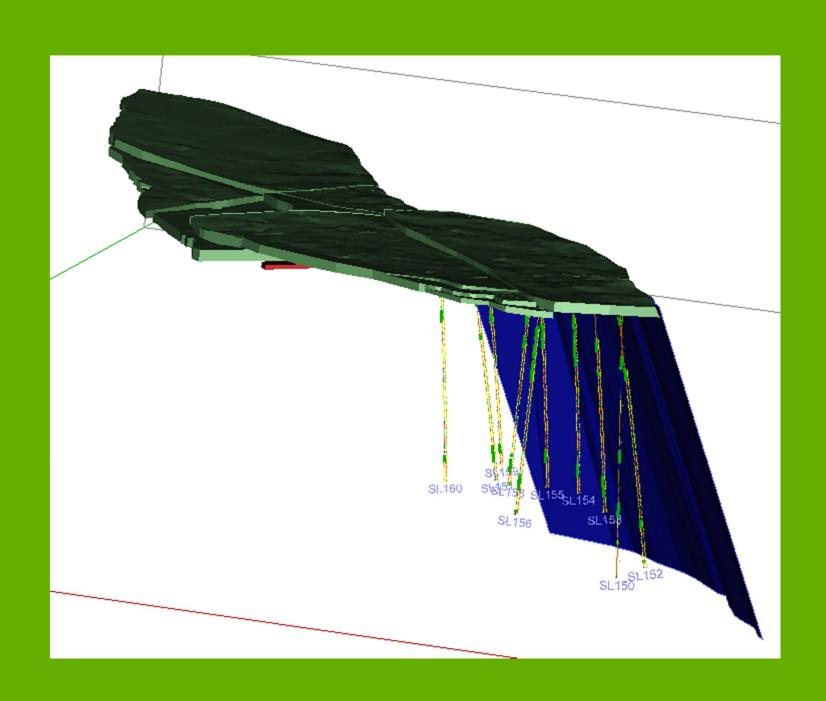
Lower Revett Exploration

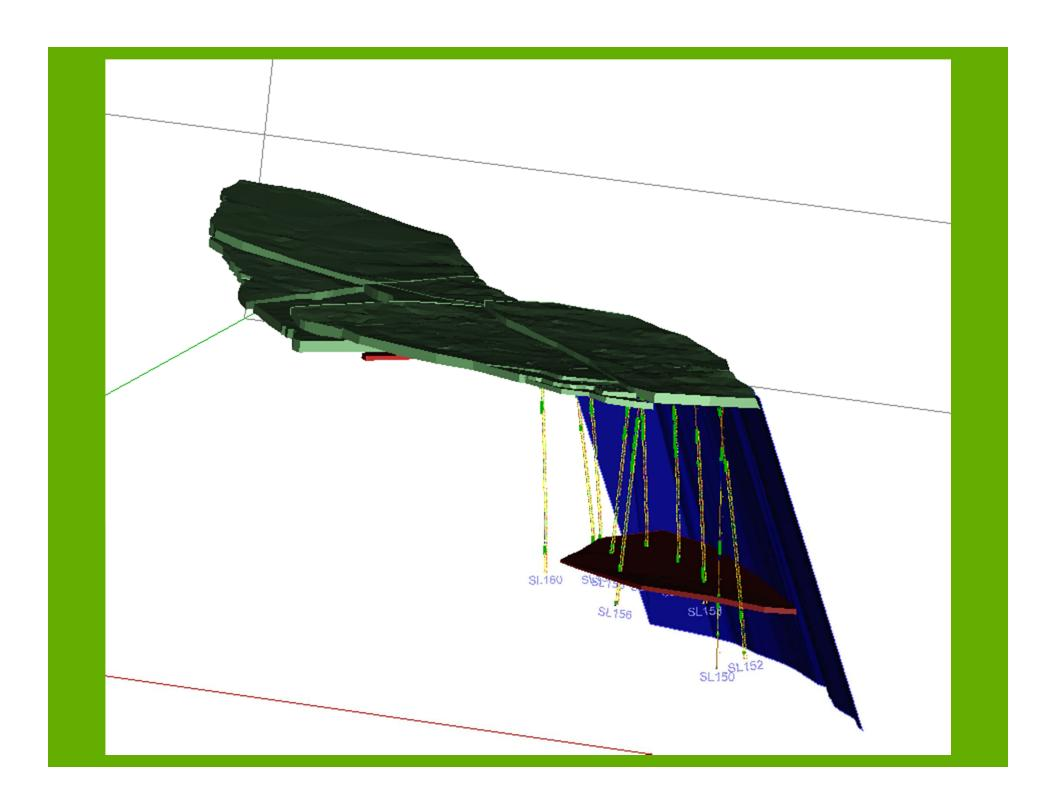
Previous Drilling

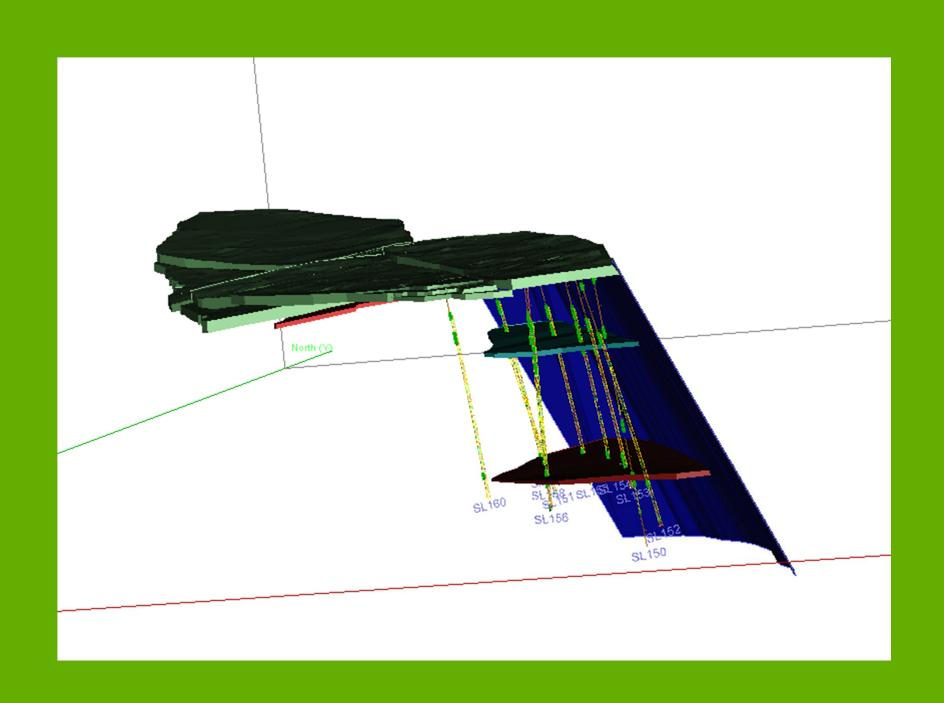


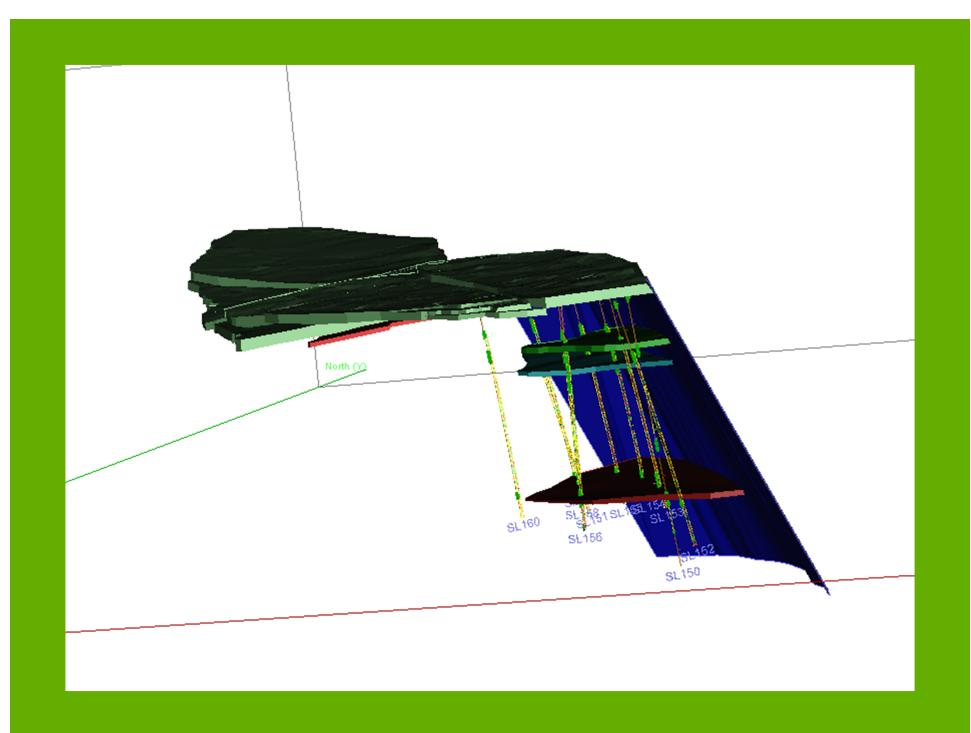
EAST FAULT?











New Lower Revett Quartzite Resources

	TONS opt Ag	ozs Ag % Cu	<u>Ibs Cu</u>
A BED	816,674 0.90	734,859 0.27	4,461,923
C BED	1,316,419 1.56	2,056,732 0.56	14,620,371
<u>I BED</u>	<u>4,015,547</u> <u>1.02</u>	<u>4,090,754</u> <u>0.27</u>	<u>21,814,506</u>

2008 to & 2012 EXPLORATION

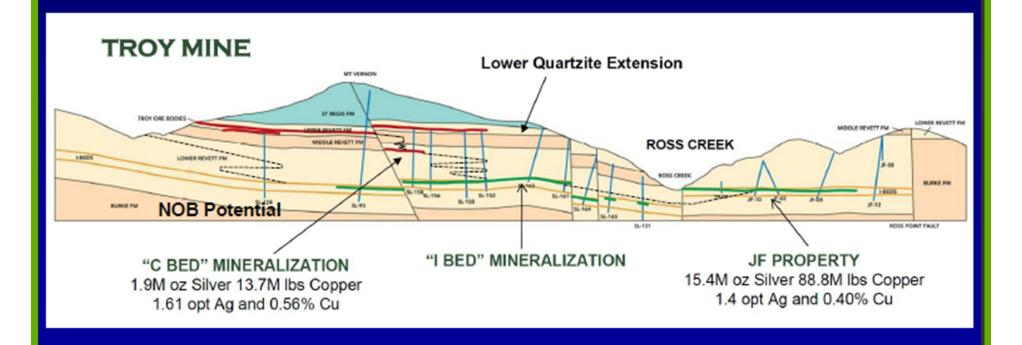
Company Core Drill

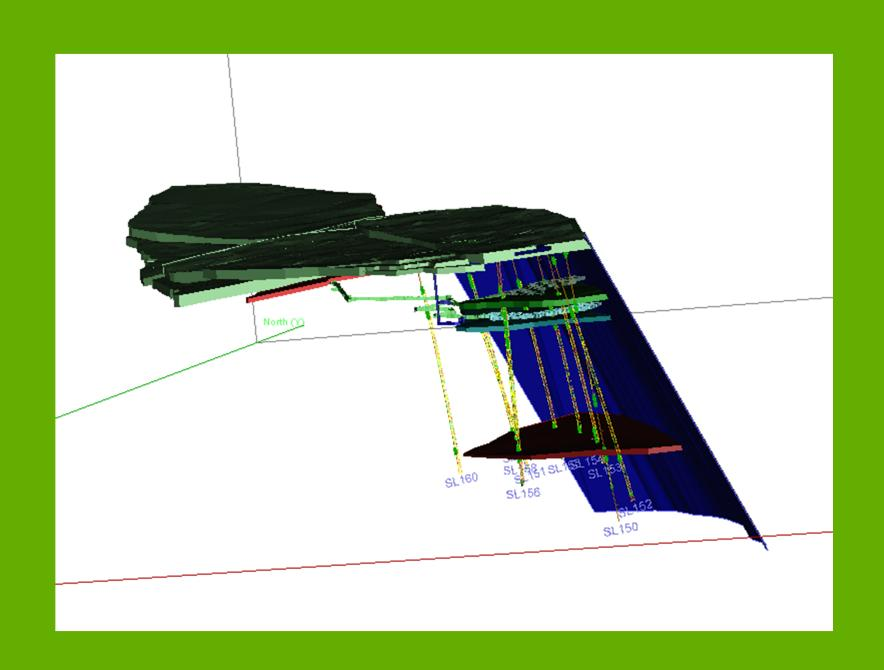
Continued
Lower Revett Exploration

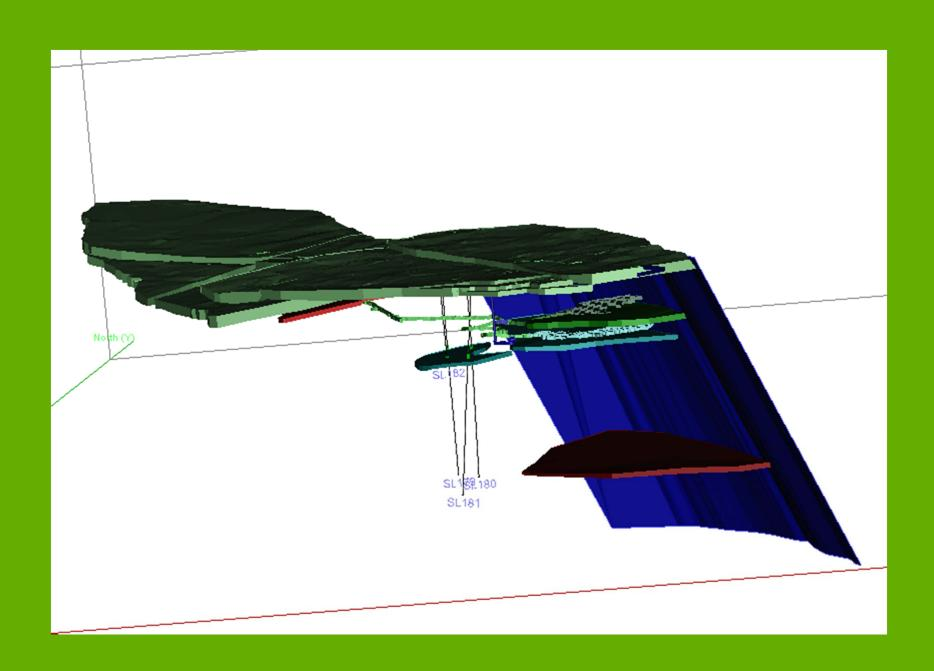
And Development

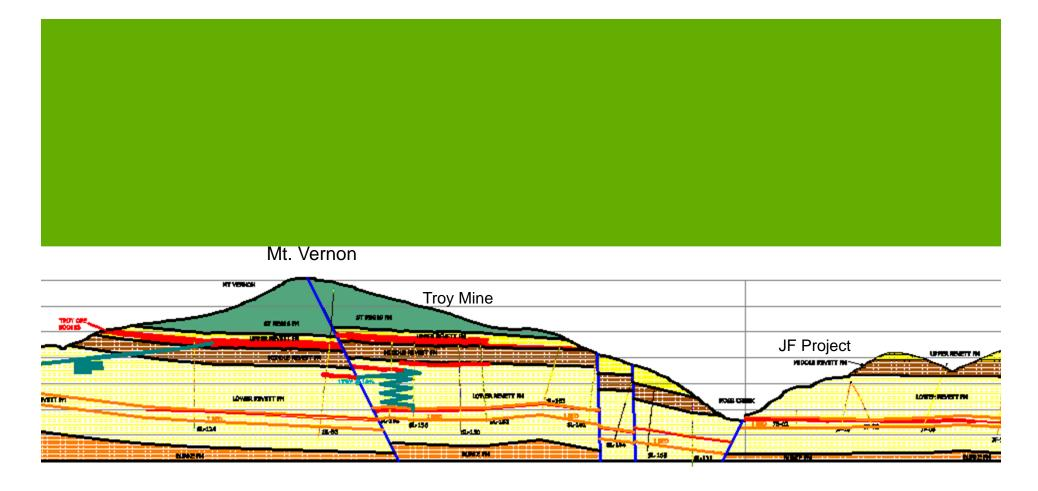


• JF Property – Historic inferred Resource

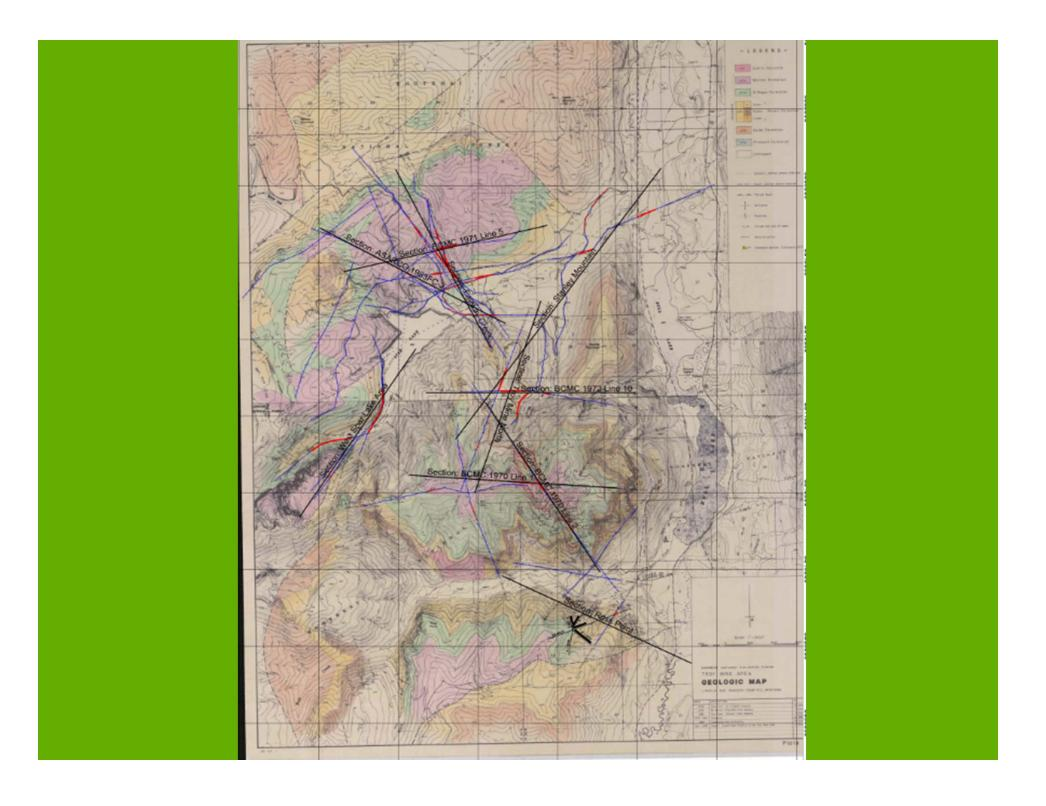




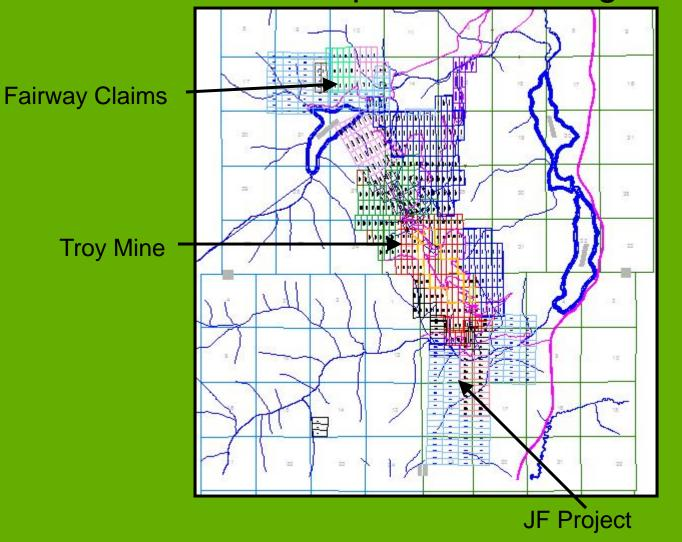


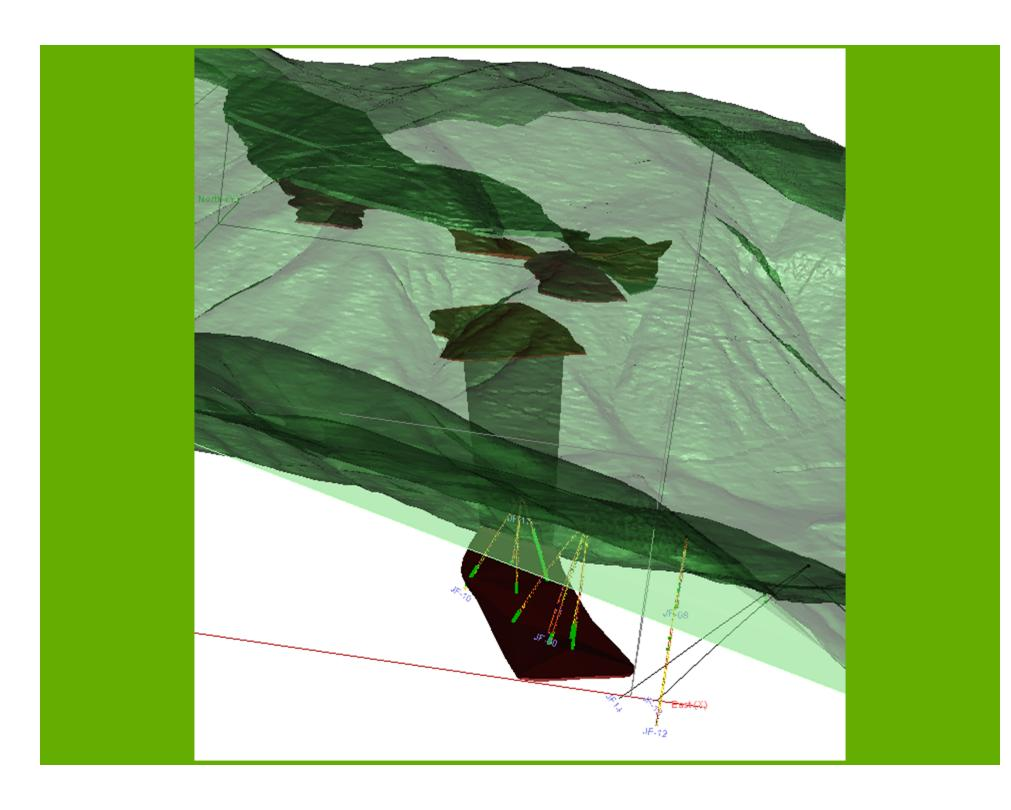






Patented & Unpatented Mining Claims





CONCLUSION

Revett Quartzites

East Fault – controls mineralization

Exploration potential on trend

Fairway Creek